GENERAL	ELECTRICAL &
Insurance coverage	BATTERY
🗅 Gloves: work & disposable	Dewer/extension
□ Tool kit	🛛 Portable generate
🗅 Flashlight	🗆 20, 30, 50 amp a
□ Collapsible shovel	Voltmeter
□ Bungee cords	Spare fuses
-	Electrical tape &
🗅 Rope	□ Spare batteries
Duct tape	Battery charger
🗅 Super glue	D Jumper cables
	Lummer canles

RV MAINTENANCE & SAFETY CHECKLIST

GENE

cord or dpaters : wire □ Jumper cables

❑ Hose kits

□ Tank cleaner

Bucket

HOLDING TANKS

□ Water pressure valve

MISCELLANEOUS

□ RV owner's manual

□ Warranty documents

St. George 🔸

50 36

UTAH STATE PARKS FIELD GUIDE STATEPARKS.UTAH.GOV

ЧІЯТ ЯUOY ИАЈ

For individual park hours visit our website stateparks.utah.gov. Utah State Parks are open every day except for Thanksgiving and Christmas.

RESERVATIONS

stateparks.utah.gov. calling 800-322-3770 8 a.m. - 5 p.m. Monday through Friday, or visit Secure a campsite, pavilion, group area, or boat slip in advance by

customer are permitted at most state parks. before desired arrival date. Up to three individual campaite reservations per may be made up to four months in advance and no fewer than two days Reservations are always recommended. Individual campaite reservations

PARK PASSES

please visit stateparks.utah.gov/passes. To see what park passes are available and the qualifications for each pass,

HERITAGE

historical and paleontological areas. between. Come travel back in time with us at our seven museums and many of all. We have Pony Express stops, dinosaur skeletons, and everything in unique cultural and natural history resources for the enjoyment and education The Heritage Program helps protect, preserve, research, and interpret our

ACCESSIBILITY

utahstateparks.reserveamerica.com or by calling 1-800-322-3770. call 801-538-7220. Accessible campsites can be reserved online at services, events, and facilities. For information about accessibility Utah State Parks is committed to accessibility in our programs,

VOLUNTEERING

parksvolunteer@utah.gov. projects. For volunteer opportunities call 801-538-7220 or email Families, service groups, and clubs are needed for fun and important couples may serve as camp hosts, greeters, educators, and interpreters. Volunteers improve, protect, and preserve Utah State Parks. Individuals and

BOATING

Juaudinbe the laws and navigation rules, and carry all required and suggested safety requires children under 13 years old to wear lifejackets when on a boat. Know user compliance, accident investigation, and search and rescue. Utah law Utah State Parks administers Utah's boating program, including education,

OFF-HIGHWAY VEHICLES

information, visit ohv.utah.gov. Operators ages 8-15 must possess an OHV education certificate. For more helmet! (Helmets are required for riders 17 and under by Utah state law.) compliance, accident investigations, and search and rescue. Always wear a programs, including education, trail maintenance, grant programs, user Utah State Parks administers summer and winter off-highway vehicle (OHV)

TRAILS, HIKING, BIKING, AND HORSEBACK RIDING

shoes and layered clothing, and carry water, sunscreen, and a first-aid kit. Canyon. Explore state parks on foot, bike, or horseback. Always wear sturdy Rainbows at Escalante Petrified Forest, and ride through lava flows at Snow Stroll the boardwalks of Rock Cliff at Jordanelle, hike the trail of Sleeping

N. V. quantum for the second s	man 2 2	May sumense - Exeminite May	danaX •	ad Site V.1.
All N rog had hundred	P	Gorder Garrier Lecker W.P	M.V. chuark units??	ceqs.cl/
dsoM (a) (b) (b) (c) (c) (c) (c) (c) (c) (c) (c) (c) (c	Anya Saya Baya Baya Baya Baya Baya Baya Ba	Sevier Sevier	(SI)	Beaver Bea
Grand Streen Niver	23 • Castle Dale	etronison Stantison Stantison Bisfichi	•rdisc 1 and a set 1 and a se	DisliiM
Carbon	brice	ucy ort-ready N could N coul		deut
Proclease Diclease Diclease	A Name A	15 231 Citk 231 Citk 231 Citk 231 Citk	alsoot 3.8 k	na)-damailt
TAN ANAL	SZ Conjulje Znuu 5 1 2 1 0 0	EE 66 17	ARCI	()
 State Parks Cities Lakes Lakes Morth 	HJIR Participa	ed gudpeur cus rodeu cus rodeu 53	Stiffen Spire	Box Elder

UTAH STATE PARK LOCATIONS

GEIGO	
Road Trip Tips	G

eduY	44
Willard Bay	43
nistnuoM doteseW	Cb
ЭдаЛ ЦађU	₽
of Natural History	
920 Dtah Field House	07
∋sbl9 ∋hT sl sidT	65
Territorial Statehouse	88
Steinaker	49
αογαες wous	98
bleñozč	œ
wolloH bns2	94
Bockport	œ
Red Fleet	œ
Quail Creek	Ū
Piute	30
ebezile9	60
Otter Creek	82
etislliM	œ
Kodachrome Basin	92
Jordanelle	Ŧ
VHO Yavia River	60
աուհե	Ø
notenitnuH	œ
listoric Union Pacific Rail Trail	C
Gunlock	50
Green River	6
Great Salt Lake	81
goosenecks	ā
VəlleV nildoD	91
Frontier Homestead	Ð
Fremont Indian	F
Fred Hayes at Starvation	B
Flight Park	a
Escalante Petrified Forest	0
Edge of the Cedars	0
Есро	6
East Canyon	8
Deer Creek	6
Dead Horse Point	9
Coral Pink Sand Dunes	
Camp Floyd	Þ
Bear Lake	ē
bnslzl 9qol9tnA	Õ
izssenA	Ó
	-

tt eduY

Rest Rest Rest Rest Rest Rest Rest Rest Rest Rest Rest		Ε Ε Ε-Λ Ε-Λ	9-) 9-) 9	•	•	b-F P-F	•	S-प्र S-प्र))	B-F B-F	Я-Н 8-Н	•	A-Z
34. Soud Hollow F C 35. Soud Hollow F-V C 36. Soud Hollow F-V C 36. Soud Hollow F-V C 36. Soud Reladition F-V C 37. Steinaker F-V C 37. Steinaker F-V C 37. Steinaker F-V C 40. Utah Field House of Natural History F-V C 41. Utah Lake F-V C 41. Utah Lake F-V C 42. Wasatch Mountain F-V C 43. Wasatch Mountain F-V C 44. Utah Lake F-V C 47. Utah Lake F-V C 48. Wasatch Mitter F-V C 49. Wasatch Mitter F-V C 40. Wasatch Mitter F-V C		Е Е-Л Е-Л	9	•	٠	₽-F	٠	S-Я)	B-F	Я-Н		A
34 Stockport F C 34 Sand Hollow F-V C 35.5 Coffield F-V C C 36.5 Coffield F-V F-V C 37.5 Cleinaker F-V F-V C 37.5 Cleinaker F-V F-V C 37.5 Cleinaker F-V F-V C 38.5 Cleinaker F-V F-V C 38.5 Cleinaker F-V F-V C 39.5 Cleinaker F-V F-V C 39.5 Cleinaker F-V F-V C 39.5 Cleinaker F-V F-V C C 39.5 Cleinaker F-V F-V F-V C 39.5 Cleinaker F-V F-V F-V F-V F-V		E-V F-V		•									
35 Rockport F C 34 Sand Hollow F-V C 35. Scoffeld F-V C C 36. Sind Hollow F-V C C 36. Scoffeld F-V C C 36. Scoffeld F-V C C 36. Territorial Statehouse F-V C C 37. Steinaker F-V C C 36. Uriah Freid House of Natural History F-V C 40. Utah Field House of Natural History F-V C	çory	V-7					•	Я			8-H		9
Rockport F C 34. Sand Hollow F-V C 35. Scofield F-V C 36. Store Kenne F-V C 36. Store Kenne F-V C 36. Store Kenne F-V C 36. This I store Place F-V C 37. Steinaker F-V C 37. Steinaker F-V C 37. Steinaker F-V C 38. This I streinaker F-V C 39. This I streinaker F-V C 39. This I streinaker F-V C	ροιλ		9-)	•	•	p-F	•	S-Я)	Н	8-H	٠	∀- 9
Rockport F C 34. Sand Hollow F-V C 35. Scoffeld F-V C 36. Store Component F-V C 37. Steinaker F-V C 37. Steinaker F-V C 37. Steinaker F-V C 38. Territorial Statehouse F-V C 38. Territorial Statehouse F-V C 38. Territorial Statehouse F-V C	ţory		9-)	•	•	∃-q	•	S-Я		B-F	8-H		
Rest Rectort F C 34. Sand Hollow F-V C 35. Scoffeld F-V C 65. Store Carbon F-V C 75. Scoffeld F-V C 76. Store Carbon F-V C 77. Store Carbon F-V C 78. Store Carbon F-V C 78. Store Carbon F-V C		K-3						Я					
33. Rockport F C <t< td=""><td></td><td>V-7</td><td></td><td></td><td>٠</td><td></td><td>•</td><td>Я</td><td></td><td></td><td></td><td></td><td></td></t<>		V-7			٠		•	Я					
35. Rockport F C 34. Sand Hollow F-V C 55. Scoffeld F-V C 66. Non-Canyon F-V C		V-7			٠		•	Я					
33. Rockport F. V C		E	9-)	•	•	p-F	•	Я)	B-F	Н	•	
Figure Figure<		Λ-J	9-)	٠	٠	p-F	•	S-A			8-H		
33. Rockport F C		E	9-)	•	•	p-F	•	Я		B-F		٠	
		Λ-J	9-)	•	•	p-F	•	S-A)	B-F	В	٠	
32. Red Fleet F		E	9-)	•	•	d	•	S-Я	Y-)	B-F	Н		A
		Н)	٠	٠	p-F	•	В	1	B-F	8-H		
7. Quail Creek C		H	9-)	•	•	d	•	В		B-F	8-H		
30. Piute		H)	•	•		•	Я		B-F		٠	
29. Palisade		H	9-)	•	•	p-F	•	ડ-પ્ર)	B-F	8-H	٠	9
28. Otter Creek F-V C		N-4	9-)	•	•	b-F	•	S-Я)	B-F		٠	
F F		Н)	•	•	p-F	•	S-8		B-F		٠	
26. Kodachrome Basin F-V C		V-7	9-)	•	•	b-F	•	S-A)		8-H		
25. Jordanelle + Rockcliff Nature Center F-V C	anter	V-7	9-)	٠	•	b-F	•	S-8)	B-F	8-H		
24. Jordan River OHV F					•		•	В				٠	
,		H	9-)	•	•	d	•	S-8)	B-F	8-H		
		H	9-)	•	•	b-F	•	S-8		B-F	8-H		
21. Historic Union Pacific Rail Trail								Я			8-H		
		H)				•	Я		B-F	8-H	٠	-
			9-)	•	•	d	•	S-8)	B-F		•	9
		V-7)	•	•	d	•	В		В			
)	•		-	•	В		-	8-H		
		N-H	9-)	•	•		•	S-8	Y		8-H	٠	-
15. Frontier Homestead 15.					•		•	В					
			9-)	•	•	H	•	S-8	1-)	Н	8-H	•	_
			9-)	•	•	b-F	•	S-8)	B-F	8-H	•	A
)					В	-				-
			9-)	•	•	p-F	•	S-8		B-F	8-H		-
10. Edge of the Cedars F-V			5.5		•	10	•	В		10	d II		
			9-)	•	•	d	•	Я)	B-F	8-H		
			9-)	•	•	d	•	S-8	λ-)	B-F	8-H		-
			9-)	•	•	g-P-F	•	S-8	~ 5	B-F	8-H		Z
)	•	•	d	•	В	X		8-H		<u> </u>
			9-)	•	•	d	•	S-8	~		H	•	-
4. Camp Floyd Stagecoach Inn Museum Floyd Stagecoach Inn Museum	una				•		•	В					-
			9-)	•	•	b-F	•	S-8)	B-F	8-H	•	
			9-D	•	•	d	•	S-8)	B	8-H	-	-
V-7 issenA.1			55		•	J	•	Я	-	G	d II		-
			Camping / Group Camping	RV Sites	Water	Hookups—Partial / Full	Picnicking	Restrooms / Showers	Cabins / Yurts / Teepees	Boating / Fishing	Hiking / Biking	Off-Highway Vehicles	Golf / Zipline / Archery







CONTACT

Utah State Parks Administrative Office 1594 W. North Temple, Suite 116 P.O. Box 146001 Salt Lake City, Utah 84114-6001 801-538-7220 stateparks.utah.gov parkcomment@utah.gov

FOR RESERVATIONS CALL:

801-322-3770 or toll-free 800-322-3770

OUR MISSION

To enhance the quality of life by preserving and providing natural, cultural, and recreational resources for the enjoyment, education, and inspiration of this and future generations.

YOUR PARK FEES PROVIDE FOR THE CARE, **PROTECTION, AND ENHANCEMENT OF STATE PARKS.**

Photos: Utah State Parks

Information contained in this brochure was accurate at the time of printing. Policies, facilities, fees, hours and regulations, etc. change as mandated. For updated information, please contact the park or visit our website at stateparks.utah.gov.

The Utah Department of Natural Resources receives federal aid and prohibits discrimination on the basis of race, color, sex, age, national origin, or disability. For information or complaints regarding discrimination, contact: Executive Director, Utah Department of Natural Resources, P.O. Box 145610, Salt Lake City, UT 84114-5610 or Equal Employment Opportunity Commission, 1801 L Street, NW, Washington DC 20507-001.

DNR STATE PAR

• **ROADSIDE AMERICA** (\$)—Discover lots of quirky roadside attractions to take fun photos with

There's a lot to discover under the wide open sky and finding

the road, call **GEICO** at 1-877-434-2678 for a free insurance

adventure is half the fun when you travel by RV. Before you hit

quote and to enroll in an Emergency Roadside Assistance Plan.

TRAVEL SMARTER WITH THESE APPS

• ROADTRIPPERS—Helps you plan your perfect road trip, with

information on eateries, attractions, scenic spots and more

• GASBUDDY-Searches for the best gas prices in your vicinity

 AROUND ME-Identifies nearest amenities to you such as bank/ATM, hospital, market, hotel, coffee shops, etc.

 LOCALEATS—Finds the best independently-owned restaurants across the U.S.

• **STAR WALK**– Reveals all the amazing stars, planets and constellations above when you point your phone to the sky

• STACK THE STATES (\$)—A fun geography game about the 50 states



GEICO, FOR YOUR RV

Some discounts, coverages, payment plans and features are not available in all states, in all GEICOcompanies, or in all situations. **GEICO** is a registered service mark of Government Employees Insurance Company, Washington, D.C. 20076; a Berkshire Hathaway Inc. subsidiary. © 2021 GEICO

🗅 Pocket knife
🗅 Fire extinguisher
🗅 Tarp
MOTOR & VEHICLE
Wheel blocks
🗅 Levelers
🗅 Motor oil /fluids
🗅 Tire pressure gage

□ WD-40

GEICO covered the costs associated with the mailing and production of this guide.



SAVINGS SO REAL YOU CAN ALMOST TOUCH THEM.

Switch to GEICO and see how easy it could be to save money on RV insurance Simply visit geico.com/rv to get started.

GEICO. FOR YOUR RV

geico.com/rv | 1-877-434-2678 | Local Office



Utah State Parks



1. ANASAZI STATE PARK MUSEUM 460 N HIGHWAY 12 BOULDER, UT 84716

Explore one of the largest Ancestral Puebloan archeological sites west of the Colorado River. Discover a portion of the original 1960s archeological excavation and tour a life-size six-room replica of an ancient dwelling. Inside the museum, view artifacts excavated from this

site, along with contemporary exhibits describing the life of the people who lived here.

2. ANTELOPE ISLAND STATE PARK 4528 W 1700 S SYRACUSE, UT 84075

This serene island on the Great Salt Lake is home to one of the largest free-roaming bison herds in the nation. Other wildlife include pronghorn antelope, deer, and a wide variety of birds. Discover spectacular sunsets and breathtaking views of the lake with 50 miles of hiking, biking,

801-773-2941

435-335-7308

and equestrian trails. A visitor center and gift shop offer great educational resources and that perfect souvenir. Explore Fielding Garr Ranch, site of the longest continually inhabited home in Utah. Antelope Island is a certified International Dark Sky Park. Causeway fee not included with the Utah State Park pass.

3. BEAR LAKE STATE PARK 435-946-3343 940 N BEAR LAKE BOULEVARD (US HWY 89) GARDEN CITY, UT 84028

Welcome to "the Caribbean of the Rockies." Sunlight reflected off of minerals suspended in the waters of Bear Lake creates its spectacular aqua-blue color. Brilliant, clear, cool water and sandy beaches lure visitors to boat, swim, fish, camp, and play. Three distinct management



areas provide a variety of amenities for day and overnight use. Come visit us at the Bear Lake Marina, Rendezvous Beach, or at one of the Eastside areas of Cisco Beach, Rainbow Cove, South Eden, North Eden, and First Point.

4. CAMP FLOYD STATE PARK MUSEUM 801-768-8932 69 W MAIN STREET FAIRFIELD, UT 84013

Experience the history of Camp Floyd at this nationally important historic site. Imagine

435-259-2614

435-654-0171

801-829-6866

435-336-9894

3,500 troops housed here in 1858 to suppress a rumored Mormon rebellion. View exhibits, artifacts, and historic structures from the camp. Attend special events throughout the year, including history camps, Pony Express exchanges, a military encampment, and school programs.

5. CORAL PINK SAND DUNES STATE PARK 435-648-2800 12500 SAND DUNE ROAD KANAB, UT 84741

Venture onto a shifting sea of coral-colored sand. Changed by winds, these dunes can move as much as 50 feet per year. The park is a popular destination for ATV riders, but is managed for multiple uses. Other activities include

photography, hiking, riding sand boards and sand sleds, and just playing in the sand. The dunes offer adventures for all.

6. DEAD HORSE POINT STATE PARK STATE ROUTE 313 MOAB, UT 84532

From 2,000 feet above, this desert mesa overlooks pinnacles and buttes carved by the Colorado River. Hike seven miles of trails, or mountain bike 17 miles of singletrack and experience the breathtaking canyon views.

Spend the night in a campground or in a yurt, and see the Milky Way at this certified International Dark Sky Park.

7. DEER CREEK STATE PARK MILE MARKER 19 US 189 WALLSBURG, UT 84082

Roughly 15 miles from the Wasatch front, in full view of the spectacular Mount Timpanogos, rests beautiful Deer Creek State Park. Deer Creek is home to a wide variety of water recreation activities such as water skiing, fishing, boating,

swimming, canoeing, and windsurfing, and is close to OHV trails. Camp full-hookup RV sites or tent sites. Fish from the shores next to day-use pavilions that include grills. Large group sites can be reserved.

11. ESCALANTE PETRIFIED FOREST STATE PARK 435-826-4466 710 N RESERVOIR ROAD ESCALANTE, UT 84726

Camp along the shores of Wide Hollow Reservoir, or rent a paddleboard or kavak to traverse its clear waters. Hike a moderate-to-strenuous trail through the petrified forest, but remember to take only photographs. Some say the petrified wood is haunted and removing a piece brings the taker nothing but bad luck

12. FLIGHT PARK STATE RE	CREATION AREA	801-533-5127
121100 N EAST FRONTAGE ROAD	DRAPER, UT 84020	

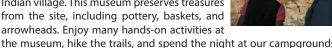
Flight Park is known worldwide as one of the best training sites for both paragliding and hang gliding. Each year approximately 700 pilots enjoy consistent morning and evening winds.

13. FRED HAYES STATE PARK AT STARVATION 435-738-2326 OLD HIGHWAY 40 DUCHESNE, UT 84021

The sprawling waters of Starvation Reservoir offer great fishing and boating. Enjoy sandy beaches and a grassy day-use area for picnics and volleyball. Beach and Mountain View campgrounds are developed. Primitive shoreline camping is available at Indian Bay, Rabbit Gulch, Juniper Point, and Knight Hollow campgrounds. Off-highway vehicles are allowed at the Knight Hollow Campground and riding area.

14. FREMONT INDIAN STATE PARK MUSEUM 435-527-4631 3820 W CLEAR CREEK CANYON ROAD SEVIER, UT 84766

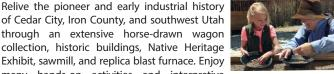
Discover artifacts, petroglyphs, and pictographs left behind by the Fremont Indians. Construction of Interstate 70 uncovered a large Fremont Indian village. This museum preserves treasures from the site, including pottery, baskets, and



the museum, hike the trails, and spend the night at our campgrounds (full hookups available).

15. FRONTIER HOMESTEAD STATE PARK MUSEUM 435-586-9290 635 N MAIN STREET CEDAR CITY, UT 84721

Relive the pioneer and early industrial history of Cedar City, Iron County, and southwest Utah



many hands-on activities and interpretive programs throughout the year, including the Art in the Park series all summer and Holidays at the Homestead in December.

16. GOBLIN VALLEY STATE PARK 435-275-4584 18630 GOBLIN VALLEY ROAD GREEN RIVER, UT 84525

Journey to this strange and colorful valley unlike any other in Utah. The landscape, AND STATE OF THE A covered with sandstone "goblins," is often compared to Mars. Explore the geology and hike among the formations. Goblin Valley is a certified International Dark Sky Park.

> **17. GOOSENECKS STATE PARK** HIGHWAY 316 MEXICAN HAT, UT 84531

Gaze at the results of 300 million years of erosion where the San Juan River winds and carves its way through the desert 1,000 feet below. This park offers a spectacular view of an amazing and rare geologic formation known as an entrenched meander. This is an undeveloped area with very limited facilities. No water is available

18.	GREAT SALT LAKE STATE PARK	801-828-0787
	MARINA OFF I-80, EXIT 104 MAGNA, UT 84044	
Grea	at Salt Lake is two to eight times saltier than	- COLORINA
	ocean and an important habitat for millions	1
	nigratory birds. Enjoy birdwatching at this	- 2
	e marina, which provides boat slips and lic viewing. The marina offers both sail and	
	orboat access, a visitor center with education	nal displays, and camping.
19.	GREEN RIVER STATE PARK	PARK 435-564-3633
	130 S FAIRWAY DRIVE GREEN RIVER, UT 84525	GOLF 435-564-888

23. HYRUM STATE PARK 405 W 300 S HYRUM, UT 84319

Box elder and maple trees surround Hyrum Reservoir, providing shade as well as habitat for waterfowl and wildlife. During the day, find a spot on the beach to cast a fishing line or relax with a good book. Enjoy the cozy campground with family and friends at night.

24. JORDAN RIVER OHV 801-533-5425 **STATE RECREATION AREA** 2824 N ROSE PARK LANE SALT LAKE CITY, UT 84116

Open from early spring to late fall, this area provides opportunities for riders of all abilities. Facilities include advanced and novice motocross tracks, a beginner area, spectator viewing, and a 3-mile loop trail parallel to the Jordan River. A grassy area with picnic tables

and shade trees is available. State Park pass is no longer accepted.

HAILSTONE 435-649-9540 **25. JORDANELLE STATE PARK** ROCK CLIFF 435-782-3030 MARINA OFF US 40, EXIT 8 HEBER CITY, UT 84032

Above the beautiful Heber Valley and along the shores of Jordanelle Reservoir are three distinct recreation areas. Hailstone, Rock Cliff, and Ross Creek offer a variety of recreation opportunities. Spend a day picnicking, camping, or boating.



Sixty-seven large stone spires called sedimentary pipes accentuate 180 million years of sandstone layers. The color and beauty here prompted a 1948 National Geographic Society expedition team to name the area Kodachrome after the popular color film.



400 E STATE ROUTE 22 ANTIMONY, UT 84712

Camp in the quiet campground, and boat and fish on the blue waters of

vehicles and mountain bikes to enjoy miles of trails in Ferron Canyon. 435-624-3268 28. OTTER CREEK STATE PARK

This quiet getaway is a great destination for ATV riders, boaters, and birders. Access three ATV trails, including the Paiute, directly from the park. Lure a

record catch from Otter Creek Reservoir or spend an evening with friends and family at the group pavilion. Go birding during spring and fall as many bird species pass through the park on their journey along the Pacific Migratory Bird Flyway.



Play 18 holes of golf, paddle or fish on Palisade Reservoir, then set up the perfect campsite. This park offers something for everyone, from its canyon golf course, deluxe cabins, RV hookups and tent camping, to off-highway vehicle access in nearby Six-Mile Canyon.

30. PIUTE STATE PARK 435-624-3268 PIUTE ACCESS ROAD OFF HIGHWAY 89 JUNCTION, UT 84740

Resting on the cliffs of the Sevier Plateau, Piute Reservoir attracts anglers who cast lines for trophy rainbow, cutthroat, and brown trout. Enjoy shoreline camping and access to the Paiute ATV Trail. This primitive park is a quiet getaway and a well-kept secret.

31. QUAIL CREEK STATE PARK 472 N 5300 W HURRICANE, UT 84737

Tucked away in southwestern Utah's red rocks, Quail Creek Reservoir has ideal weather and some of the best fishing in the state, making it a favorite destination for locals. Warm, clear waters welcome boaters, campers, and anglers. A wheelchair-accessible fishing platform provides a waterside

435-245-6866 35. SCOFIELD STATE PARK

STATE ROUTE 96 OFF US 6 SCOFIELD, UT 84526

Camp, boat, and fish at this year-round recreation destination situated high in the Manti-LaSal Mountains. During winter, ice fish, snowmobile, and cross-country ski in a spectacular mountain setting. Three separate areas offer amenities for day and overnight use.

36. SNOW CANYON STATE PARK 1002 SNOW CANYON DRIVE IVINS, UT 84738

Explore the trails and dunes of beautiful Snow Canyon on foot, bike, and horseback. Camp in the peaceful campground surrounded by ancient lava flows and red Navajo sandstone. Discover the secrets of the desert landscape through seasonal nature programs.

37. STEINAKER STATE PARK 4335 N HIGHWAY 191 VERNAL, UT 84078

Fish for rainbow trout, largemouth bass, and bluegill on the vast waters of Steinaker Reservoir. Enjoy sandy beaches, swimming, boating, and waterskiing, and then stay in a campsite (hookups available) under the starry skies of Dinosaurland.

38. TERRITORIAL STATEHOUSE STATE PARK MUSEUM

435-679-8562

PARK 435-835-7275

GOLF 435-835-4653

435-879-2378

435-789-4432

435-336-2241

435-680-0715

123

50 W CAPITOL AVENUE FILLMORE, UT 84631

Explore Utah's early history in its oldest existing governmental building. The Statehouse is actually the south wing of a much larger building that was never completed and now offers exhibits revealing the story of Utah's territorial period.

39. THIS IS THE PLACE HERITAGE PARK 2601 SUNNYSIDE AVENUE SALT LAKE CITY, UT 84108

Journey back in time at Old Deseret Village, a collection of more than 40 historical homes and buildings brought to life by historical interpreters. Visit This Is The Place Monument, which marks the end of the 1,300-mile Mormon Trail. This is The Place Foundation, a nonprofit organization, manages the park. State Park passes are not accepted here.

40. UTAH FIELD HOUSE OF NATURAL HISTORY STATE PARK MUSEUM 496 E MAIN STREET VERNAL, UT 84078

Discover the prehistoric world of fossils and explore the dinosaur garden. Within an 80-mile radius of Vernal, evidence of one billion years of Earth's history is visible. Utah Field House reveals this geologic story with hands-on exhibits and activities.

41. UTAH LAKE STATE PARK 4400 W CENTER STREET PROVO, UT 84601

Utah's largest freshwater lake provides fishing access for channel catfish, walleye, white bass, black bass, and several species of panfish. Spend an evening RV or tent camping, then powerboat, canoe, or sail the day away on Utah Lake.

42. WASATCH MOUNTAIN STATE PARK 1281 WARM SPRINGS DRIVE MIDWAY, UT 84049 CAMPGROUND 435-654-3961

Year-round adventure awaits. Golf, hike, bike, camp, horseback ride, snowmobile, crosscountry ski, and snowshoe at the 23,000-acre Wasatch Mountain State Park. During warmer months reserve a tee time at the popular Lake, Mountain, Silver, or Gold golf courses. In winter,

SOLDIER HOLLOW VENUE AT



PARK 435-654-1791

GOLF 435-654-0532

ski, snowshoe, or snowmobile through the alpine terrain.

435-654-2002



SUMMER 435-448-9449

WINTER 435-687-2491

435-628-2255

435-789-4432

435-743-5316



801-582-1847

435-789-3799




435-678-3348

435-627-0293

435-649-6839





8. EAST CANYON STATE PARK 5535 S HIGHWAY 66 MORGAN, UT 84050

Tucked away in the mountains of northeastern Utah, East Canyon Reservoir is a popular destination for boating, fishing, and camping. Stay in one of four yurts year-round to enjoy the outdoors with a few comforts of home. East Canyon also holds a bit of history. Explore

the nearby Mormon Pioneer Trail, the route taken by the Donner-Reed and Mormon pioneer parties as they traveled west in the mid-1800s.

9. ECHO STATE PARK 2115 ECHO DAM ROAD COALVILLE, UT 84017

Conveniently located in northeastern Utah, Echo State Park offers year-round recreation for visitors. After enjoying a day on the lake boating or fishing, spend the night in the campground talking around the fire. In the winter months, Echo State Park is a popular ice fishing destination. No matter the season, Echo State Park provides great recreational experiences for visitors.

10. EDGE OF THE CEDARS STATE PARK MUSEUM 435-678-2238 660 W 400 N BLANDING, UT 84511

View one of the largest collection of Ancestral Puebloan (Anasazi) pottery on display in the Four Corners region and explore an authentic Puebloan village behind the museum. In addition to permanent collections, Edge of the Cedars offers special exhibits, festivals, and events throughout the year.



Rest under a canopy of cottonwood trees or accept the challe

hole golf course on the banks of the Green River. The park is a starting point for boaters adventuring through Labyrinth and Stillwater canyons. Annual events include golf and disc golf tournaments. Be sure to join us for the annual Melon Days Festival the third weekend in September.

20. GUNLOCK STATE PARK GUNLOCK DRIVE GUNLOCK, UT 84733

Boat, swim, or fish the tranquil waters of Gunlock Reservoir, or enjoy a peaceful spot along the shoreline. Located in southwestern Utah, Gunlock is open to water recreation and camping year-round.

21. HISTORIC UNION PACIFIC RAIL TRAIL STATE PARK PO BOX 754 PARK CITY, 84060

Weaving its way from Park City to Echo Reservoir, this 28-mile, non-motorized trail provides a close-up view of area wildlife and wildflowers. Explore the trail on foot, mountain bike, skis, or horseback.

22. HUNTINGTON STATE PARK 435-687-2491 1343 MOHRLAND ROAD HUNTINGTON, UT 84528

Cinnamon-colored buttes provide a backdrop for this quiet desert oasis. Popular with locals, this warm-water reservoir is ideal for waterskiing, fishing, and catching crawdads. Huntington is a great weekend destination or a perfect picnic spot.

experience for visitors.

32. RED FLEET STATE PARK 8750 N HIGHWAY 191 VERNAL, UT 84078

Enjoy the red rock walls and beaches, and rent paddle boards, kayaks, and canoes. Join us for the annual Paddlefest in the third week of June. Hike to 200-million-year-old-dinosaur tracks, have a picnic, or camp in one of 38 campsites.

33. ROCKPORT STATE PARK 9040 N HIGHWAY 302 PEOA, UT 84061

Find first-rate, year-round recreation at this northern Utah destination. During summer, fish, boat, or waterski on Rockport Reservoir, and encounter wildlife on trail hikes. Camp in a tent, yurt or RV at one of several developed and primitive campgrounds. During winter, ice fish, crosscountry ski, and access nearby snowmobile trails. Note: Yurts are operated by a concessionaire.

34. SAND HOLLOW STATE PARK 3351 S SAND HOLLOW ROAD HURRICANE, UT 84737

With ideal weather and a sport for every season, Sand Hollow has something for everyone. Full hookup and no-hookup sites are available. Reservations recommended! Ride 16,000 acres of open sand, trails, and rock crawling on Sand Mountain, or launch from one of two boat

ramps. Visit the underwater dive park and explore hidden treasures. Boat and OHV rentals, dive equipment, and tank fill available on site, along with a store and restaurant

2002 OLYMPIC DRIVE MIDWAY, UT 84049

Discover Soldier Hollow at the southern end of Wasatch Mountain State Park, Hike, bike, ski or snowshoe the 33-kilometer 2002 Olympic Winter Games course year-round. Go tubing on the West's longest lift-served tubing hill. Biathlon activities, races, and special events are scheduled throughout the year.

43. WILLARD BAY STATE PARK 900 W 650 N #A WILLARD, UT 84340

Enjoy swimming from sandy beaches, fishing, boating on 10,000 surface acres of water, and birding along campground trails. Spend the day or stay a weekend at North or South marinas. Both offer launch ramps, campgrounds, and picnic areas. During winter months, Willard Bay



is home to nesting eagles and hosts an annual Christmas holiday light show.

44. YUBA STATE PARK

1225 SYUBA DAM ROAD LEVAN, UT 84639

Sandy beaches, off-highway vehicle riding, ziplining, boating, a park store with food and rentals, and warm waters lure visitors to Yuba State Park. The reservoir is one of the largest in the state. Developed camping, cabins, and primitive camping are available in campgrounds



and designated beach areas. Anglers can fish for the biggest northern pike in the state, walleye, yellow perch, bass, and channel catfish year-round.



435-734-9494

435-758-2611